





Fox River Corridor Plan Online Survey & Interactive Mapping

McHenry County, the City of McHenry, and CMAP launched an online survey and interactive mapping exercise to gather insights on existing issues and opportunities within the Fox River Corridor study area. The online survey and interactive mapping exercise were open to the public from October 8 through November 27, 2020. There were 104 survey respondents and 10 other participants that contributed to the interactive map. The information below is being used to inform the Existing Conditions Report as well as the remainder of the planning process.

Online Survey Questions and Results

Q1: Where do you think this plan should focus its analysis? Please rank the items and place them in your preferred order, with 1 being most important and 5 being least important.

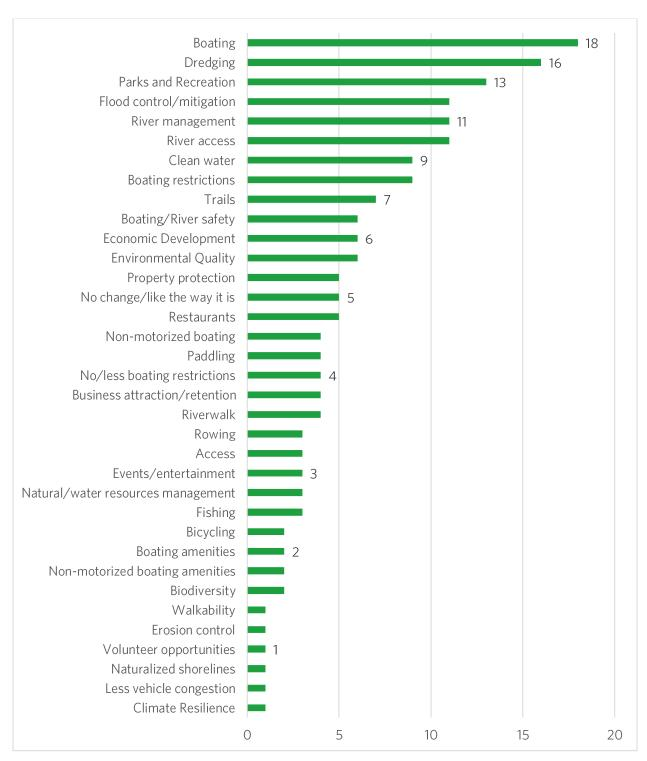








Q2: What is most important to you along the Fox River from Burtons Bridge to Johnsburg? What would make you enjoy the river more?

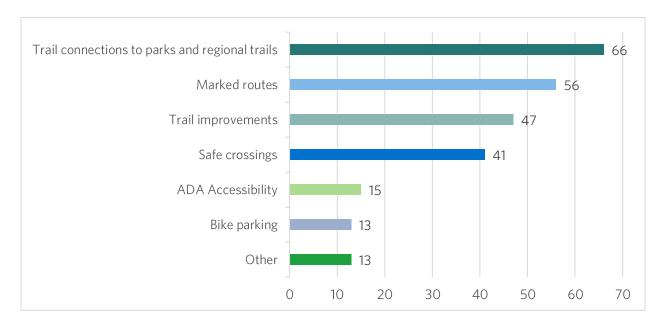




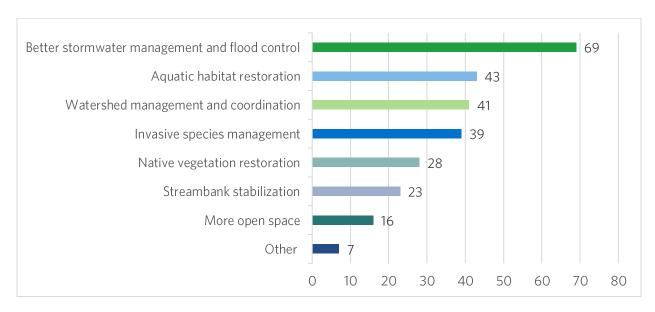




Q3: Choose what's important to you regarding Bicycling and Walking (max 3)



Q4: Choose what's important to you regarding Environmental Quality (max 3):

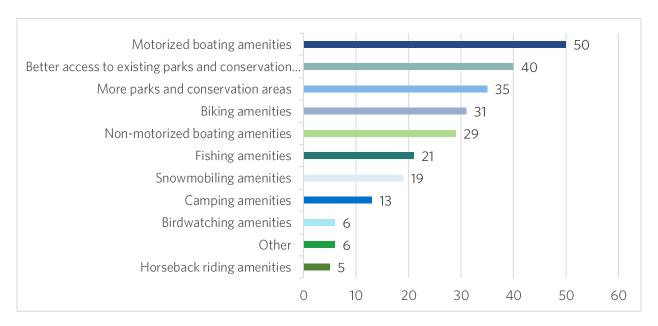




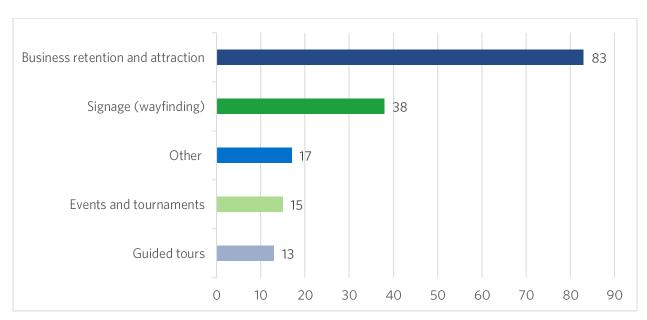




Q5: Choose what's important to you regarding Parks and Recreation (max 3)



Q6: Choose what's important to you regarding River-oriented Businesses + Activities (max 3):

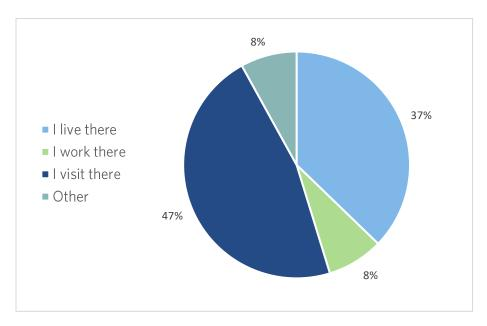




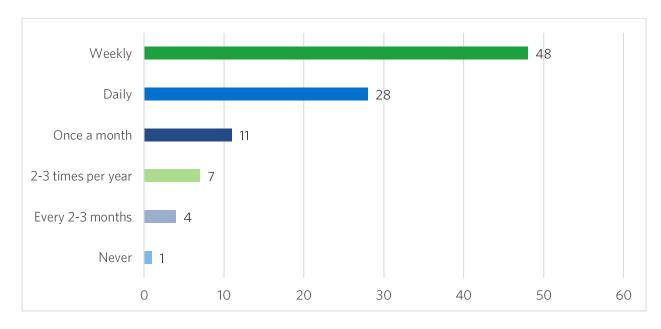




Q7: What is your relationship to the Fox River Corridor?



Q8: How often do you go to this section (Burtons Bridge to Johnsburg) of the Fox River?

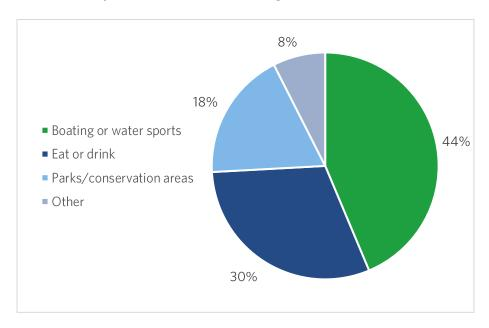




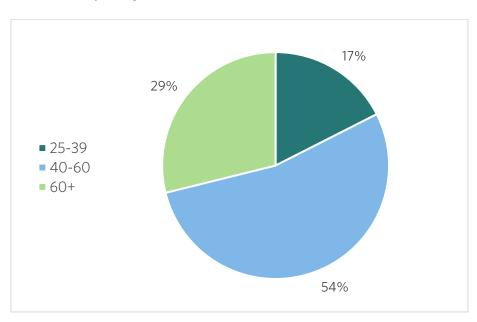




Q9: What are your main reasons for visiting the Fox River? (max 2)



Q10: What is your age?

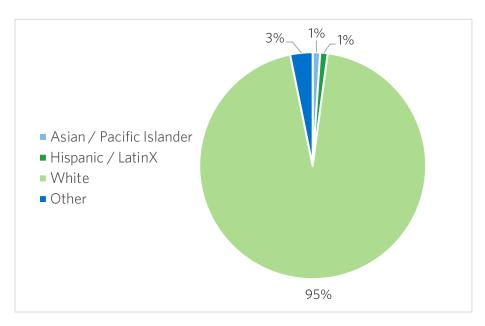








Q11: How do you identify?



Q12: Do you have any additional comments or questions?

We received 50 additional comments that have been recorded as further input that is being used to inform the planning process.







Online Interactive Mapping

As part of our online engagement, survey respondents were asked identify opportunities and improvement areas on a map of the Fox River Corridor. Pins were categorized into 8 different topics that respondents selected when they placed their pins. A total of 22 pins were dropped, majority of which were along the river in the City of McHenry. Other popular areas for opportunities/improvements included Moraine Hills State Park, Miller Riverfront Park, and the Stickney Run Conservation Area.

Q: What type of opportunity/improvement would you like to see here? Check all that apply.

